

Hurricane Preparedness Brief

Jaret Mats Emergency Manager USAG-Miami Directorate of Operations



- Understanding Destructive Weather Hazards
- South Florida Hazards & Risk Analysis
- How to Be Prepared
- Resources & Information
- Post storm actions and recovery





South Florida Destructive Weather





Vaisala's National Lightning Detection Network® (NLDN®) Cloud-to-Ground Lightning Incidence in the Continental U.S. (1997 - 2012)

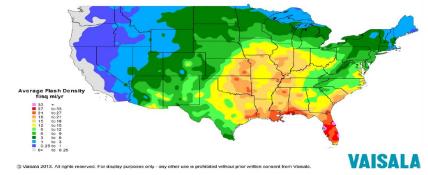


Figure 3: Cloud-to-around lightning from 1997-2012, courtesv of Vaisala







- Cone predictions are often misinterpreted as impact area vs. storm <u>center</u> (eye) path
- NOAA acknowledges intensity predictions are unreliable
- Rapid changes require constant monitoring
- Wind speed category 'downgrade' does not mean less threat: Hide from wind; Run from water.

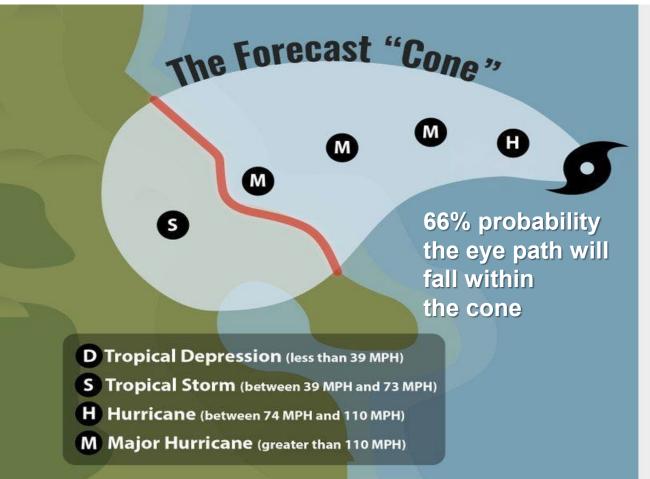


Tracks of hurricane centers within 65 miles of Miami since 1865





Understanding the Cone



What it tells you.

The probable forecast track of the **center of the storm** up to 5 days out from its current position.

About **two-thirds of the time**, the center of the storm will remain in the cone.

What it doesn't tell you.

The size of the storm.

The impacts both within the cone and outside the cone. Impacts often occur well outside of the cone.







Hurricane Preparedness Determine Your Risk







Tornadoes



Flooding & rainfall



weather.gov



NOR



Storm Surge vs Flood Zones

Flood zone: Mapped by FEMA for use in the National Flood Insurance Program. Each flood zone designation tells homeowners exactly what the risk is for flooding at their property over a period of years, regardless of the cause. By law, all homes in high-risk zones carrying a mortgage must be covered by flood insurance.

The Flood Zones and the Storm Surge Planning Zones are determined by different methods and have different purposes. Residents must check both zones.

Flood Zone Map

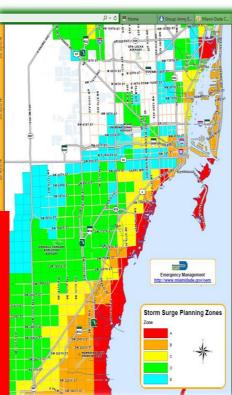


You **CAN** be impacted by hurricane tidal surge flooding **WITHOUT** being in a 100 year flood plain!

You **CAN** be in a flood zone without being in a Storm Surge Planning Zone.

Evacuation zones are normally based on Storm Surge zones but check with your county!

Storm Surge Map (SLOSH)



Storm Surge Planning Zones: Based on hurricane storm surge determined by the National Hurricane Center using ground elevation and the area's vulnerability to water from lakes/oceans being pushed over land by a hurricane. The storm surge planning zones are marked from A through E.

23May2022



Know Your Zone

Know your Storm Surge/Evacuation Zone

• Miami Dade Storm Surge Interactive map (also on Ready MDC app):

http://mdc.maps.arcgis.com/apps/webappviewer/index.html?id=4919c85a439f40c68d7b3c81c3f44b58

- Broward Storm Surge/Evacuation: <u>http://www.broward.org/Hurricane/Pages/EvacuationRoutes.aspx</u>
- Palm Beach County Surge/Evacuation (also on PBC Dart app):

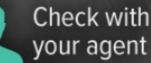
https://www.discover.pbc.gov/org/publicsafety/dem/Publications/Evacuation%20-Zones.pdf





Hurricane Preparedness **Get an Insurance Checkup**






your agent

Know your policy



Consider flood insurance


Keep documents with you







Hurricane Preparedness Complete a Written Plan





Have a contact list




Keep critical documents together for quick access



Have at least one contact outside of the impact area



Share your plan







Hurricane Preparedness Develop an Evacuation Plan





Find out if you live in an evacuation zone 495 Plan several routes

Have a go bag for supplies

Plan for your pets

weather.gov

23May2022



Follow evacuation orders if given



Hurricane Preparedness Strengthen Your Home

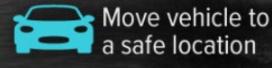




Trim trees

Secure loose outdoor items

Secure all doors




weather.gov

23May2022





Hurricane Preparedness Assemble Disaster Supplies





Food & water

Keep gas tank full

S

Cash on hand

Medicine &

prescriptions

Radio, batteries, phone chargers

weather.gov







Basic Hurricane Kit Essentials

- Water: one gallon per person, per day (3-day supply for evacuation, 2-week supply for home).
- **Food:** non-perishable, easy-to-prepare items (3-day supply for evacuation, 2-week supply for home).
- Medications: (7-day supply) and medical items.
- Flashlights or Solar Powered Light Source
- Radio, battery-powered or hand-crank (NOAA Weather Radio if possible).
- Extra batteries.
- First aid kit.
- Multi-purpose tool, like Leatherman or Swiss Army knife.



Build a Kit/s



• Prepare for worst case scenario

- Fail to plan=plan to fail.
- Build kit/s and review/replenish/cycle supplies (72 hours minimum)
 - Know the difference between Emergency Kit and Disaster Kit
 - Emergency kit should have 72 hours of supplies
 - Disaster kit for longer periods of no electricity or water lasting 14-30 days, even minor hurricanes may result in week(s) of power loss/boil water orders
 - Talk the plan and kit over with your family get input!
 - Use checklists particularly for the last-minute changes to planning.

• Exercise the plan – find gaps and instill confidence

- For example, Pre-Hurricane season: test your kit for a day! 3 meals from kit; no lights or plug-in electricity for 1 night (spare batteries, power bank, card games)
- Does your spouse/family have access to everything to be ready without you if you are TDY or deployed?

Inform your relatives and supervisor of your plan and/or evacuation

23May2022



Hurricane Preparedness Help Your Neighbor






Help your neighbors prepare



Help your neighbors evacuate



Check-in after the storm passes







After the Storm

- Monitor the news before, during and after the storm for information on curfews, shelters, relief centers, contaminated water order
- Contact relatives/supervisor with your status (consider texting)
- Minimize calls and driving to allow emergency calls, first responders and utility repair personnel to get through
- Conduct a damage assessment and take photos of damage if possible
- Keep all receipts
- No generators indoors (or near air vents, windows)
- Avoid injury limited emergency response capability (e.g., removing debris/cutting down trees/ flooded areas)

Post Storm Potential Conditions and Hazards

- Do not trust what you cannot see! (debris blocked & flooded streets)
- Drive with caution due to missing traffic lights/stop signs
- Shortage of food, water, fuel and supplies
- Prepare for prolonged loss of utilities and public services; downed power lines
- · Boil water orders due to contamination





Hurricane

Resources

Be Prepared







- Miami Dade Emergency Management
 - <u>http://www.miamidade.gov/oem</u>
- Broward Emergency Management
 - <u>http://www.broward.org/Hurricane</u>
- Monroe County Emergency Management
 - <u>https://www.monroecounty-fl.gov</u>
- Emergency Management Resources:
- www.readysouthflorida.org (FL counties)
- <u>www.floridadisaster.org</u> (FL state)
- <u>https://www.ready.gov</u> (Federal)
- SC Hurricane Hotline: 305-437-3919





Weather

- <u>https://www.nhc.noaa.gov/</u>
- Consider apps like "My Radar", "Max Tracker" (local 10 news)
- Local News and Weather (Battery operated radio in kit!)

County Resources

- Miami Dade Emergency Management <u>http://www.miamidade.gov/oem</u> (App: ReadyMDC, plus alert signup available)
- Broward Emergency Management <u>http://www.broward.org/hurricane</u> (Alert signup available)
- Monroe County Emergency Management <u>https://www.monroecounty-fl.gov</u>
- Palm Beach Public Safety (App: PBCDart; plus alert signup available) <u>http://discover.pbcgov.org/publicsafety/dem/pages/default.aspx</u>





Discussions & Questions?

Mr. Jaret Mats, USAG-Miami Emergency Manager